

#### KITTITAS COUNTY COMMUNITY DEVELOPMENT SERVICES

411 N. Ruby St., Suite 2, Ellensburg, WA 98926 CDS@CO.KITTITAS.WA.US Office (509) 962-7506 Fax (509) 962-7682

"Building Partnerships - Building Communities"

December 10, 2014

Cruse & Associates PO Box 959 Ellensburg, WA 98926

Kittitas County Public Works 411 N Ruby Street, Suite 1 Ellensburg, WA 98926

RE: Transmittal of Comments - Boat Ramp Short Plat (SP-14-00004)

Dear Mr. Cruse:

Enclosed are the comments received regarding the Boat Ramp Short Plat (SP-14-00004) during the comment period:

September 16, 2014	Kittitas County Department of Public Works – Christina Wollman
September 16, 2014	Washington State Department of Health – Russell Mau
September 24, 2014	Washington State Department of Ecology - Gwen Clear
September 24, 2014	Washington State Department of Transportation – Rick Holmstrom
September 25, 2014	Kittitas County Fire Marshal – Brenda Larsen
October 31, 2014	Washington State Department of Health – Russell Mau
October 31, 2014	Kittitas County Department of Public Works - Christina Wollman
October 31, 2014	Kittitas County Fire Marshal – Brenda Larsen
November 17, 2014	Washington State Department of Transportation – Rick Holmstrom

Please review all comments and notify me of any questions regarding this matter, I can be reached at (509) 962-7079, or by e-mail at <a href="mailto:kaycee.hathaway@co.kittitas.wa.us">kaycee.hathaway@co.kittitas.wa.us</a>. I will be issuing a decision based in part on the comments received.

Sincerely,

Kaycee K Hathaway Staff Planner



# KITTITAS COUNTY DEPARTMENT OF PUBLIC WORKS

#### MEMORANDUM

TO:

Kaycee Hathaway, Community Development Services

FROM:

Christina Wollman, Planner III

DATE:

September 16, 2014

SUBJECT:

Boat Ramp Short Plat SP-14-00004

#### The following shall be conditions of preliminary approval:

- 1. Joint-Use Driveway: A joint-use access shall serve no more than two tax parcels. See Kittitas County Road Standards, 9/6/05 edition.
  - a. Access easements shall be a minimum of 20' wide. The roadway width shall have a minimum width of 12'.
  - b. The surface requirement is for a minimum gravel surface depth of 6".
  - c. Maintenance of driveway approaches shall be the responsibility of the owner whose property they serve. The County will not maintain accesses.
  - d. Any further subdivision or lots to be served by proposed access may result in further access requirements.

Single-Use Driveway: A single-use access shall serve no more than one lot. See Kittitas County Road Standards, 9/6/05 edition.

- a. The roadway shall be a minimum of 8' wide with gravel surface.
- b. Maintenance of driveway approaches shall be the responsibility of the owner whose property they serve. The County will not maintain accesses.
- c. Any further subdivision or lots to be served by proposed access may result in further access requirements.
- 2. Lot Closure: It is the responsibility of the Professional Licensed Surveyor (PLS) to ensure the lot closures are correct and accurate.
- 3. Access Permit: An approved access permit shall be required from the Department of Public Works prior to creating any new driveway access or performing work within the county road right of way.

Page 1 of 1



# KITTITAS COUNTY DEPARTMENT OF PUBLIC WORKS

Kirk Holmes, Director

#### DETERMINATION OF CONCURRENCY FINDING

Project:	TC-13-00010 Boat Ramp Short Plat SP-14-00004
----------	--

Description: A 3-lot short plat.

Proponent: Chris Cruse PO Box 959

Ellensburg, WA 98926

Landowner: Kittitas County Public Works

> 411 N Ruby St, Suite 2 Ellensburg, WA 98926

Location: The project is located at 160 Boat Ramp Rd, Vantage, WA, in a portion of

Section 30, T17N, R23E, WM in Kittitas County. Assessor's map number:

17-23-30010-0011.

Serving Roadway: Boat Ramp Road

Capacity Allocation: No additional trip generation expected.

Kittitas County Department of Public Works has determined there will not be a significant impact to the County roads serving this project and there is sufficient capacity on the serving roadways for the additional traffic to be generated by this project. No mitigation will be required. This decision was made after review of the completed transportation concurrency management application which is on file with Public Works. This information is available to the public on request.

This concurrency finding is issued under KCC 12.10. This determination may be appealed within 15 days of this notification to the Road Variance Committee. The applicant may request reconsideration of the results of the concurrency evaluation by the Public Works Director within 15 days of this notification.

Sept 14,2014 Signed:

Date:

From: Mau, Russell E (DOH) < Russell.Mau@DOH.WA.GOV>

Sent: Tuesday, September 16, 2014 10:43 AM

**To:** Holly Duncan; Kaycee Hathaway

**Subject:** RE: Notice of Application: SP-14-00004 Boat Ramp

Vantage has sufficient connections to allow this additional water connection.

Thanks,

#### Russell E. Mau, Ph.D., P.E.

Regional Engineer

Department of Health, Office of Drinking Water

16201 East Indiana Avenue, Suite 1500, Spokane Valley, WA 99216

Desk: 509-329-2116 Fax: 509-329-2104

Russell.Mau@DOH.WA.GOV

Public Health - Always Working for a Safer and Healthier Washington

Visit our web site at www.doh.wa.gov/ehp/dw

From: Holly Duncan [mailto:holly.duncan@co.kittitas.wa.us]

**Sent:** Tuesday, September 16, 2014 10:25 AM **To:** Mau, Russell E (DOH); Kaycee Hathaway

Subject: RE: Notice of Application: SP-14-00004 Boat Ramp

Yes, Kittitas County Water District #6 is Vantage.

From: Mau, Russell E (DOH) [mailto:Russell.Mau@DOH.WA.GOV]

Sent: Tuesday, September 16, 2014 8:27 AM

To: Kaycee Hathaway; Holly Duncan

Subject: RE: Notice of Application: SP-14-00004 Boat Ramp

Ms. Hathaway:

I would like confirmation on what system is providing them water, because we do not have a "District 6" in our records. Perhaps Holly knows of this system?

Thanks,

#### Russell E. Mau, Ph.D., P.E.

Regional Engineer

Department of Health, Office of Drinking Water

16201 East Indiana Avenue, Suite 1500, Spokane Valley, WA 99216

Desk: 509-329-2116 Fax: 509-329-2104

Russell.Mau@DOH.WA.GOV

Public Health - Always Working for a Safer and Healthier Washington

Visit our web site at www.doh.wa.gov/ehp/dw

**From:** Kaycee Hathaway [mailto:kaycee.hathaway@co.kittitas.wa.us]

Sent: Friday, September 12, 2014 1:34 PM

To: Mau, Russell E (DOH)

Subject: RE: Notice of Application: SP-14-00004 Boat Ramp

The applicant has verbally confirmed that they have water and sewer hook ups. I can contact them asking for additional information about whom they receive their sewer connections from if you would like.

Kaycee K Hathaway Kittitas County

Community Development Services/ Planner I

Phone: (509) 962-7079

Email: kaycee.hathaway@co.kittitas.wa.us

From: Mau, Russell E (DOH) [mailto:Russell.Mau@DOH.WA.GOV]

Sent: Friday, September 12, 2014 1:10 PM

**To:** Kaycee Hathaway

Cc: Sayrs, Brian A (DOH); Serr, Ben A (DOH)

Subject: RE: Notice of Application: SP-14-00004 Boat Ramp

Ms. Hathaway:

DOH wants confirmation regarding any water service for the 3 lots. The text on the submittal on Page 3 of 3 of the Short Plat Application states "3 lot short plat with services provided by Kittitas Co Water District 6". Are they receiving water from Kittitas Co Water District 6?

DOH does NOT have a record of a water system named "Kittitas Co Water District 6" or any other reasonable variation of this (such as spelling out "Co").

Thanks,

#### Russell E. Mau, Ph.D., P.E.

Regional Engineer

Department of Health, Office of Drinking Water

16201 East Indiana Avenue, Suite 1500, Spokane Valley, WA 99216

Desk: 509-329-2116 Fax: 509-329-2104

Russell.Mau@DOH.WA.GOV

Public Health - Always Working for a Safer and Healthier Washington

Visit our web site at www.doh.wa.gov/ehp/dw

From: Kaycee Hathaway [mailto:kaycee.hathaway@co.kittitas.wa.us]

Sent: Friday, September 12, 2014 9:31 AM

**To:** Brenda Larsen; Renfrow, Brent D (DFW); Candie M. Leader; Christina Wollman; PRESTON, CINDY (DNR); ECY RE CRO SEPA COORDINATOR; 'enviroreview@yakama.com'; Moore, Erin (DOHi); Kaehler, Gretchen (DAHP); Holly Duncan; 'Jan Jorgenson (jorgenja@cwu.edu)'; 'Jessica Lally (jessica@yakama.com)'; 'jmarvin@yakama.com'; J Markell; 'Johnson Meninick (johnson@yakama.com)'; Julie Kjorsvik; Kim Dawson; HAZLETT, LINDA (DNR); Lisa Iammarino; Lisa Lawrence; Johnston, Mike (DOHi); 'nelmsk@cwu.edu'; Patti Johnson; Mau, Russell E (DOH); Teske, Mark S (DFW); DNR RE AQ LEASING RIVERS; 'Thalia Sachtleben (enviroreview@yakama.com)'; Sayrs, Brian A (DOH); tribune@nkctribune.com; Moore, Erin (DOHi); Allison Kimball (brooksideconsulting@gmail.com); tribune@nkctribune.com; J Markell; Johnston, Mike (DOHi); Holmstrom, Rick; Prilucik, Jacob (PrilucJ@wsdot.wa.gov)

Cc: Doc Hansen

Subject: Notice of Application: SP-14-00004 Boat Ramp

#### SP-14-00004 Boat Ramp Short Plat In County Network

#### SP-14-00004 Boat Ramp Short Plat Out of County Network

#### No SEPA Checklist was submitted with this application

#### Comment Period ends Friday, September 29, 2014.

Kittitas County has received the above referenced land use application. Agencies within the county network may review the application master file via the above link. Agencies outside of the county network may view the related documentation at the by following this link: <a href="http://www.co.kittitas.wa.us/cds/landuse.asp">http://www.co.kittitas.wa.us/cds/landuse.asp</a> and opening the designated file by application number or by opening the above link. Comments within the body of an email are encouraged, but may be submitted as attachments or via US Mail.

Kaycee K Hathaway Kittitas County Community Development Services/ Planner I

Phone: (509) 962-7079

Email: kaycee.hathaway@co.kittitas.wa.us

Notice: All email sent to this address will be received by the Kittitas County email system and may be subject to public disclosure under Chapter 42.56 RCW and to archiving and review.



# STATE OF WASHINGTON DEPARTMENT OF ECOLOGY

15 W Yakima Ave, Ste 200 • Yakima, WA 98902-3452 • (509) 575-2490

September 24, 2014

RECEIVED

SEP 2 5 2014

KITTITAS COUNTY

GDS

Kaycee Hathaway Kittitas County Community Development 411 N. Ruby Street, Suite 2 Ellensburg, WA 98926

Re: SP-14-00004

Dear Ms. Hathaway:

Thank you for the opportunity to comment on the short subdivision of approximately 9.02 acres into 3 lots, proposed by Kittitas County Public Works. We have reviewed the application and have the following comments.

#### WATER RESOURCES

Dividing a piece of property is often the first step in a proposed development. Water availability is essential for development. Ecology encourages the development of public water supply systems, whether publicly or privately owned, to provide water to regional areas and developments. The submitted checklist does not contain sufficient information to evaluate water availability or the adequacy of water rights. Ecology believes water availability should be addressed by the county and the project proponent in the threshold determination for this subdivision.

If you have any questions or would like to respond to these Water Resources comments, please contact **Jacquelyn Metcalfe** at (509) 457-7148.

Sincerely,

Gwen Clear

Environmental Review Coordinator Central Regional Office

(509) 575-2012

Gwen Clear

3522



From: Holmstrom, Rick <HolmstR@wsdot.wa.gov>
Sent: Wednesday, September 24, 2014 8:20 AM
To: Kaycee Hathaway; Christina Wollman

Cc: Gonseth, Paul; Hicks, Bill; Seaward, Mike; Kroll, Chris

**Subject:** I-90 Vantage Boat ramp short plat

Attachments: Deed 1-D.PDF; Deed 1-D Boundary Trace.pdf; 201409240700.pdf; Vantage 2014.pdf;

Sheet 1 of 5 (MP 136.18 to MP 136.56) LE 420+00 to LE 440+00 (Wanapum Rd

Interchange).TIF

#### Kaycee/Christina-

WSDOT finds ownership issues with this proposal. Our records indicate that WSDOT owns a significant portion of this land. From the proposed short plat, it is the majority of lot 3. I have attached the conveyance deed (AFN 280710) and boundary trace of this deed. We have no records indicating other than our ownership. Also attached is the GIS parcel mapping which more or less, is consistent with our records.

I spoke to Chris Cruse yesterday, who referred me to the title report. Within this report, it identifies a number of conveyance deeds after 1960. I guess it is possible that one of these may be a conveyance of property from WSDOT back to the County, but we have no record of this and our right-of-way plan (attached) has no reference to any conveyance back to the County. We note the reference to "4.22 acres of excess r/w" on this plan but have no record of change in ownership.

I checked the certification of the Vantage highway back to the County in 1966, and that certification begins at VE 2+80.8. Meaning, that process did not convey or relinquish ownership of the property in question.

In the absence of a deed or some other instrument indicating otherwise, WSDOT is the owner of the majority of this property in the short plat.

This short plat cannot move forward.

Comments are due next Monday. WSDOT recommends the County either suspend or terminate this proposal. If the County or proponent has records to indicate otherwise, please provide us the appropriate document and we will review accordingly.

## **QUIT CLAIM DEED**

In the Matter of Primary

State Highway No. 7, Vantage Bridge West Approach

KNOW ALL MEN BY THESE PRESENTS, That the Grantor Kittitas County, a municipal corporation,

for and in consideration of the sum of

Dollars.

convey and quit claim to the State of Washington, the following described real estate and any after acquired interest therein, situate in County, in the State of Washington:

All that portion of the east half of the following described Parcel "A" lying between the hereinafter described lines 1 and 2:

LINE 1: A line drawn parallel with and 100 feet southerly when measured at right angles and/or radially from the "IE" center line of PSH No. 7, Vantage Bridge West Approach.

LINE 2: Beginning on the east line of said Parcel "A" at the point of intersection with a line drawn parallel with and 100 feet northerly when measured at right angles and/or radially from the "LW" center line, PSH No. 7, Vantage Bridge West Approach, thence westerly along said parallel line to a point opposite Highway Engineer's Station LW 442+11 and 100 feet northerly therefrom, which point is also 50 feet northeasterly from the center line of the temporary connection of said highway; thence northwesterly parallel with and 50 feet northeasterly when measured at right angles and/or radially from the center line of said temporary connection to the north line of said Parcel "A"; thence westerly along said north line to the west line of the east half of said Parcel "A".

ALSO, all that portion of the west half of said Parcel "A" lying between the hereinafter described lines 3 and 4:

LINE 3: Beginning on the east line of the west half of said Parcel "A" at the point of intersection with a line drawn parallel with and 100 feet southerly when measured at right angles and/or radially from the "LE" center line of PSH No. 7, Vantage Bridge West Approach; thence westerly along said parallel line to a point opposite Highway Engineer's Station LE 434+11.2 and 100 feet southerly therefrom which point is also 125 feet easterly from the "VE" center line of said highway; thence southwesterly in a straight line to a point opposite Highway Engineer's Station VE 18+30 and 60 feet southeasterly therefrom; thence west to the west line of the northeast quarter of the northeast quarter, Section 30, Township 17 North, Range 23 East, W.M.

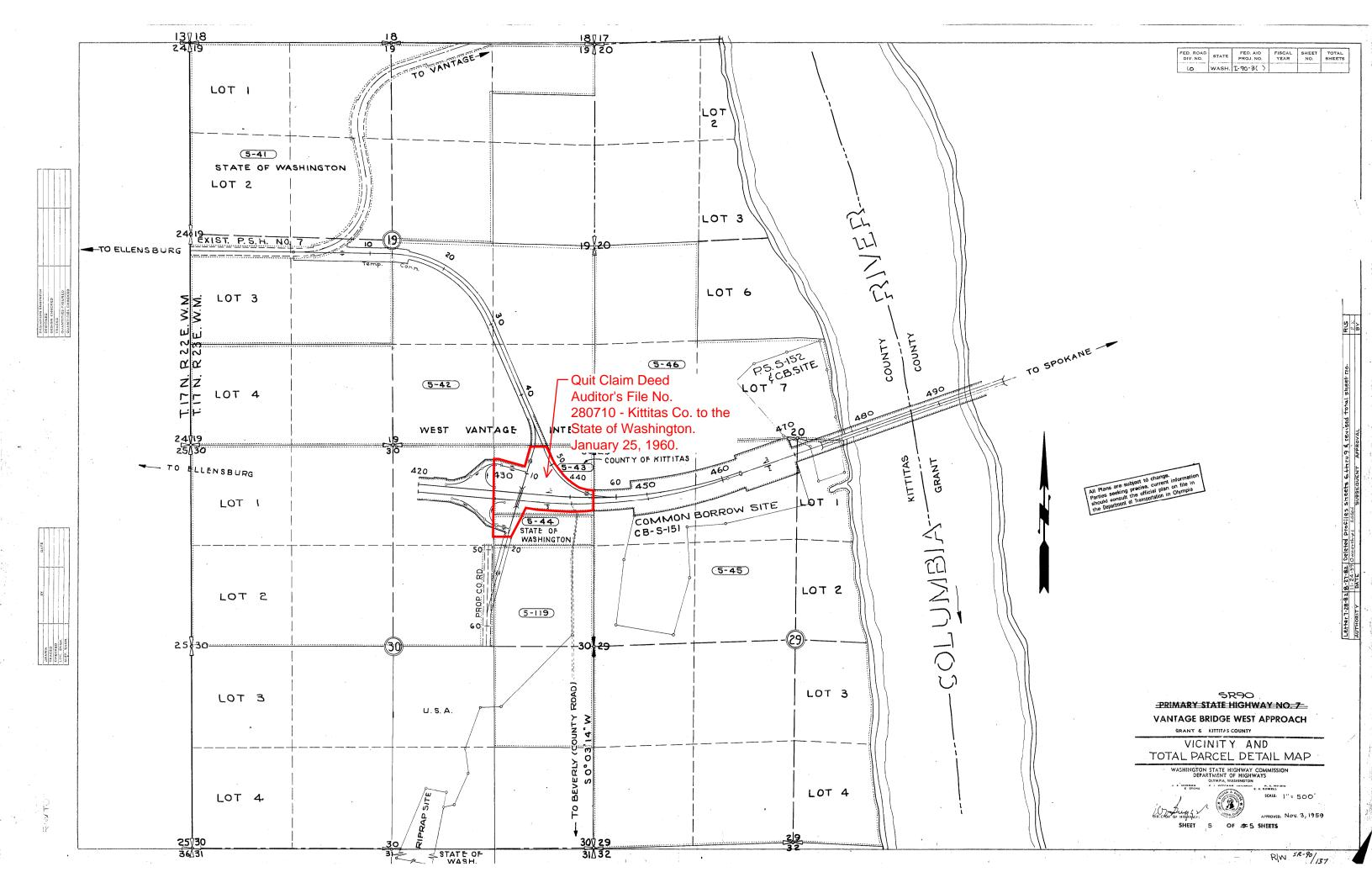
LINE 4: Beginning at the northeast corner of the west half of said Parcel "A", thence west along the north line of said Parcel "A" to the point of intersection with a line drawn parallel with and 50 feet northwesterly when measured at right angles and/or radially from the "VE" line of PSW No. 7, Vantage Bridge West Approach; thence southerly along said parallel line to a point opposite Highway Engineer's Station LW 433+70.5 and 360 feet northerly therefrom, thence northwesterly in a straight line to a point opposite Highway Engineer's Station LW 430+00 and 420 feet northerly therefrom; thence westerly in a straight line to a point opposite Highway Engineer's Station LW 428+50 and 400 feet northerly therefrom.

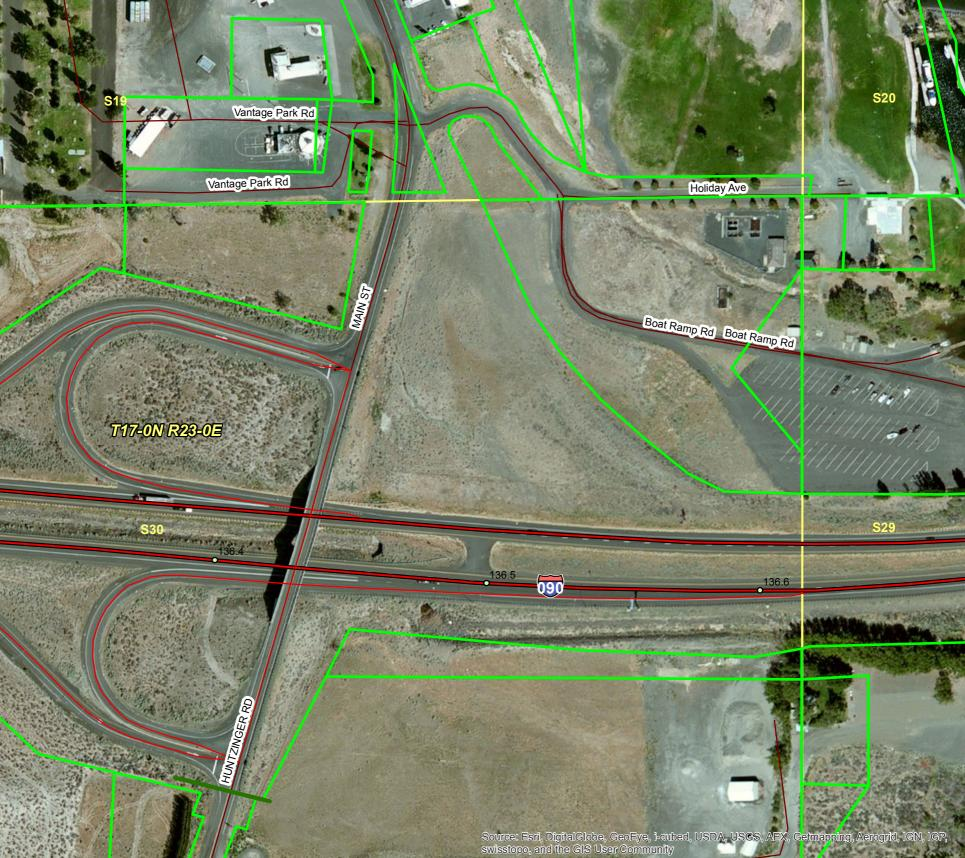
PARCEL "A": The northeast quarter of the northeast quarter of Section 30, Township 17 North, Range 23 East, W.M., EXCEPT the south 400 feet thereof, and EXCEPT public road rights of way.

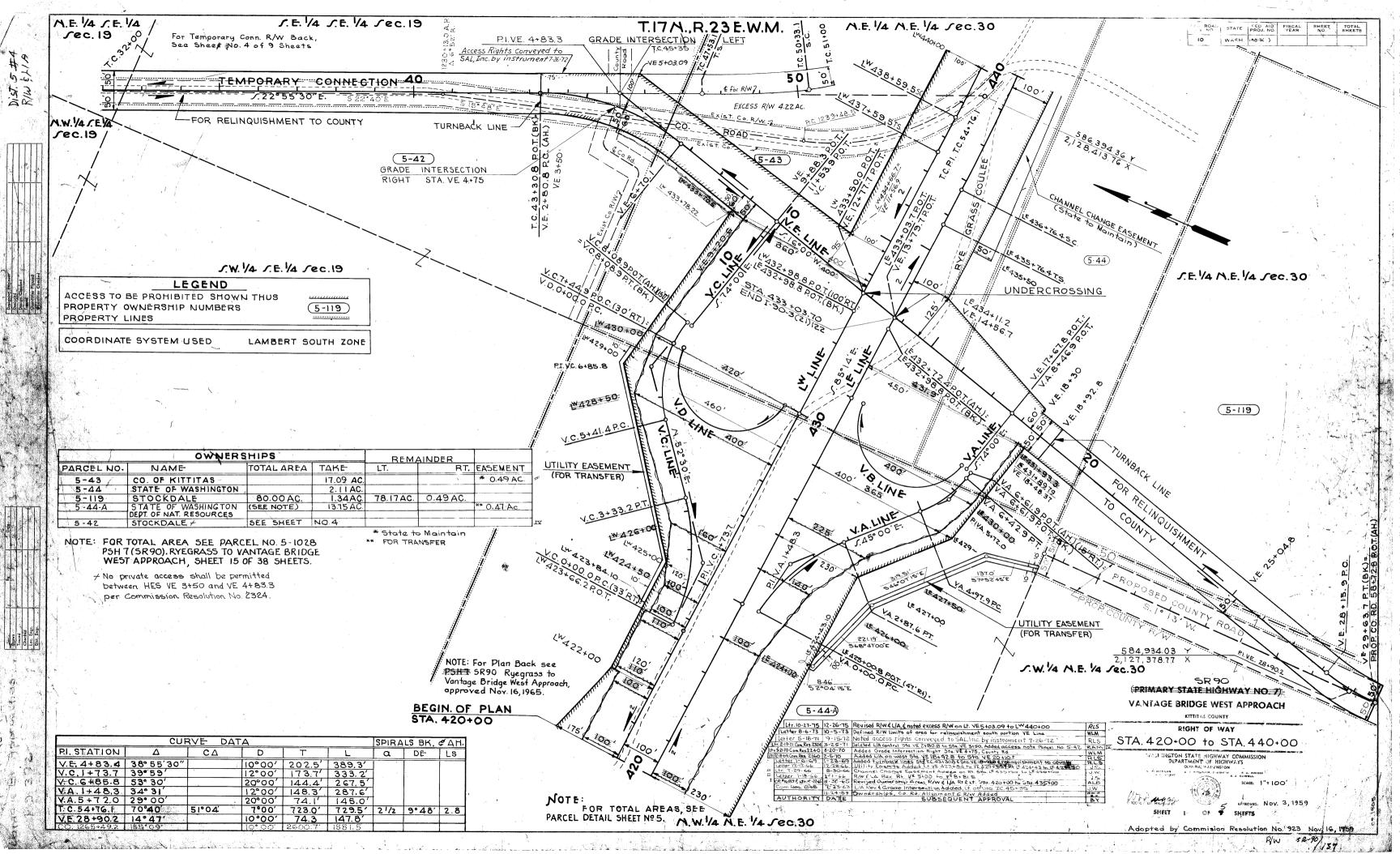
The lands being conveyed herein contain an area of 16.78 acres, more or less, the specific details concerning all of which are to be found within that certain map of definite location now of record and on file in the office of the Director of Highways at Olympia, and bearing date of approval November 3, 1959, revised November 24, 1959, and the center line of which is also shown of record in Volume A of Highway Plats, pages 44 and 45, records of said county.

ALSO, the Grantors herein convey and quit claim to the State of Washington all rights of ingress and egress (including all existing, future or potential easements of access, light, view and air) to, from and between Primary State Highway No. 7, Vantage Bridge West Approach, and the remainder of said Parcel "A".

It is perstood and agree and Novembergof shall not the writing	d that the delivery of t become binding upon t for the State of Washi	ngton, Department	of Highways, by t	he Chief
of	ecember 1959	Board of Count	y acting by and y Commissioners	- Cin-ough 10-5
traved	JAN 2 5 1960	~ 11 /	athurk c	hairman
	· <del>-</del>	Joe M'	mana	n
DEPARTMENT OF HIG			. <b>P</b>	lember
By Chief Right of		<b> </b>		
Chief Right of	Way Agent.			
STATE OF WASHINGTON,	)	,		
County of	88.			
I, the undersigned, a notar	g public in and for the	State of Washington	by certify the	t on this
day of		- 1	y appeared b	en ne
		1		
to me known to be the individu	al described in and			and so
knowledged thatsigned		3		4
the uses and purposes therein m		J'ee und		2000, Jon
Given under my hand and		ıd year last above w	ritten.	<del></del>
STATE OF WASHINGTON )				
County of Kittitas	S <b>S.</b>		l for the State of Washi	.,
I, the undersigned, a N certify that on this 28th				
	ensen. Albert S.			
		,		<del></del>
acknowledged the said instru	y, that executed the ment to be the free Washington, for the uthorized to execute s of Kittitas	e within and foreg and voluntary act a uses and purpose a said instrument County, Wa	oing instrument and deed of sai s therein mention	and d, oned, and Cthe
		<del></del>	www.official.com	in the
in the state of th	ave hereunto set my tten.	nand and allixed	my official seal	Tit die
	ر المراجعة المراجعة المراجعة	Lanin San	Tea)	٠
		Public in and For	the State of Was	hington
com courses more successive	Residing	g at Ellen	Sburg	
	Albert of the Control of Marie 1985		"	Q.
Sounts	50 A		No	
	RECORDED CONTRARED	3 2	ded mail to OF HIGHWAYS , WASH. State Highway	A.L.
	RECORD COMPA	Se la	HWA High	1 1
M S B H	336	PAGE Audito	I mai HIG VASE. ate ]	2 2 1
			ordec 'OF' 'IA, V	<b>A</b> 3 3
CLA 29 run 20 county TO OF WA		+: <b>-4</b> : .	When recorded mail to DEPARTMENT OF HIGHW OLYMPIA, WASH. State High	17 12 12 12 12 12 12 12 12 12 12 12 12 12
	Volum	A SHI	Whe O. O.	13 3
TA Ett.			DEP!	4 63
0 9 11 LS	ed: 12	DUNTY FATE OF ARION	When recorded mail to DEPARTMENT OF HIGHWAYS OLYMPIA, WASH. Primary State Highwa, Vantaga Bridge West. Approach	Was







# REVENTOR OF THE MARSHAL

# KITTITAS COUNTY FIRE MARSHAL'S OFFICE

411 N. Ruby St., Suite 2, Ellensburg, WA 98926

Office (509) 962-7657 Fax (509) 962-7682

September 25, 2014

Kaycee Hathaway Community Development Services 411 N. Ruby Street, Suite 2 Ellensburg, WA 98926

Re: Boat Ramp (SP-14-00004)

Dear Ms. Hathaway:

After conducting a review of the above named project, I have the following comments:

- The driveway(s) for the new property must comply with Kittitas County Code, i.e. any driveway greater in length than 150' shall be no less than 16 feet in width.
- The addresses shall be posted at the front of the property and easily visible from the road to emergency responders.
- Any new structures or substantial development to existing structures will require a WUI permit.
- All future development must comply with the International Fire Code.

Any questions or concerns regarding fire service features may be directed to the Kittitas County Fire Marshal's Office at 509-962-7000.

Sincerely,

Brenda Larsen Fire Marshal

From: Mau, Russell E (DOH) < Russell.Mau@DOH.WA.GOV>

Sent: Friday, October 31, 2014 9:58 AM

**To:** Kaycee Hathaway

Cc: Holly Duncan; Holly Myers; Sayrs, Brian A (DOH); Serr, Ben A (DOH)

**Subject:** RE: Notice of Application: SP-14-00004 Boat Ramp

Ms. Hathaway:

As with the other submittal – sufficient capacity in the water system, but it took these extra steps for DOH to "concur".

Thanks,

#### Russell E. Mau, Ph.D., P.E.

Regional Engineer

Department of Health, Office of Drinking Water

16201 East Indiana Avenue, Suite 1500, Spokane Valley, WA 99216

Desk: 509-329-2116 Fax: 509-329-2104

Russell.Mau@DOH.WA.GOV

Public Health - Always Working for a Safer and Healthier Washington

Visit our web site at www.doh.wa.gov/ehp/dw

From: Kaycee Hathaway [mailto:kaycee.hathaway@co.kittitas.wa.us]

**Sent:** Friday, October 31, 2014 9:55 AM

To: Mau, Russell E (DOH)

**Subject:** RE: Notice of Application: SP-14-00004 Boat Ramp

Dr. Mau,

In regards to SEPA please refer to WAC 197-11-800(6)(a). As too the contemplated water and sewage please refer to the attached.

Kaycee K Hathaway

**Kittitas County** 

Community Development Services/ Planner I

Phone: (509) 962-7079

Email: kaycee.hathaway@co.kittitas.wa.us

From: Mau, Russell E (DOH) [mailto:Russell.Mau@DOH.WA.GOV]

**Sent:** Friday, October 31, 2014 9:05 AM

**To:** Kaycee Hathaway

Cc: Holly Duncan; Holly Myers

Subject: RE: Notice of Application: SP-14-00004 Boat Ramp

Ms. Hathaway:

Any reason why no SEPA – what is the future concept for water/sewer for the three parcels?

#### Thanks,

Russell E. Mau, Ph.D., P.E.

Regional Engineer

Department of Health, Office of Drinking Water

16201 East Indiana Avenue, Suite 1500, Spokane Valley, WA 99216

Desk: 509-329-2116 Fax: 509-329-2104

Russell.Mau@DOH.WA.GOV

**Public Health - Always Working for a Safer and Healthier Washington** 

Visit our web site at www.doh.wa.gov/ehp/dw

**From:** Kaycee Hathaway [mailto:kaycee.hathaway@co.kittitas.wa.us]

**Sent:** Friday, October 31, 2014 9:00 AM

**To:** Brenda Larsen; Renfrow, Brent D (DFW); Candie M. Leader; Christina Wollman; PRESTON, CINDY (DNR); ECY RE CRO SEPA COORDINATOR; 'enviroreview@yakama.com'; Moore, Erin (DOHi); Kaehler, Gretchen (DAHP); Holly Duncan; 'Jan Jorgenson (jorgenja@cwu.edu)'; 'Jessica Lally (jessica@yakama.com)'; 'jmarvin@yakama.com'; J Markell; 'Johnson Meninick (johnson@yakama.com)'; Julie Kjorsvik; Kim Dawson; HAZLETT, LINDA (DNR); Lisa Iammarino; Lisa Lawrence; Johnston, Mike (DOHi); 'nelmsk@cwu.edu'; Patti Johnson; Mau, Russell E (DOH); Teske, Mark S (DFW); DNR RE AQ LEASING RIVERS; Blackford, Candi (DOHi); 'Thalia Sachtleben (enviroreview@yakama.com)'; Sayrs, Brian A (DOH); tribune@nkctribune.com; Holly Myers; Allison Kimball (brooksideconsulting@gmail.com); tribune@nkctribune.com; J Markell; Johnston, Mike (DOHi); Holmstrom, Rick; Prilucik, Jacob (PrilucJ@wsdot.wa.gov)

Cc: Doc Hansen

**Subject:** Notice of Application: SP-14-00004 Boat Ramp

SP-14-00004 Boat Ramp Short Plat In County Network

SP-14-00004 Boat Ramp Short Plat Out of County Network

No SEPA Checklist was submitted with this application

Comment Period ends Monday, November 17, 2014.

Kittitas County has received the above referenced land use application. Agencies within the county network may review the application master file via the above link. Agencies outside of the county network may view the related documentation at the by following this link: <a href="http://www.co.kittitas.wa.us/cds/landuse.asp">http://www.co.kittitas.wa.us/cds/landuse.asp</a> and opening the designated file by application number or by opening the above link. Comments within the body of an email are encouraged, but may be submitted as attachments or via US Mail.

Kaycee K Hathaway
Kittitas County
Community Development Services/ Planner I

Phone: (509) 962-7079

Email: kaycee.hathaway@co.kittitas.wa.us

RCW and to archiving and review.

From: Christina Wollman

Sent: Friday, October 31, 2014 9:41 AM

**To:** Kaycee Hathaway

**Subject:** RE: Notice of Application: SP-14-00004 Boat Ramp

Hi Kaycee,

The conditions of approval I prepared for the original version of this short plat will also apply to this revised version.

Christina Wollman, AICP CFM

Planner III | Floodplain Manager [p] 509.962.7051 | [f] 509.962.7663

From: Kaycee Hathaway

**Sent:** Friday, October 31, 2014 9:00 AM

**To:** Brenda Larsen; 'Brent Renfrow (Brent.Renfrow@dfw.wa.gov)'; Candie M. Leader; Christina Wollman; 'Cindy Preston (cindy.preston@dnr.wa.gov)'; 'CROSEPACOORDINATOR@ECY.WA.GOV'; 'enviroreview@yakama.com'; Erin Moore; 'Gretchen.Kaehler@DAHP.wa.gov'; Holly Duncan; 'Jan Jorgenson (jorgenja@cwu.edu)'; 'Jessica Lally (jessica@yakama.com)'; 'jmarvin@yakama.com'; J Markell; 'Johnson Meninick (johnson@yakama.com)'; Julie Kjorsvik; Kim Dawson; 'linda.hazlett@dnr.wa.gov'; Lisa Iammarino; Lisa Lawrence; Mike Johnston; 'nelmsk@cwu.edu'; Patti Johnson; 'russell.mau@doh.wa.gov'; 'Teske, Mark S'; 'rivers@dnr.wa.gov'; Candi Blackford; 'Thalia Sachtleben (enviroreview@yakama.com)'; 'Brian.Sayrs@doh.wa.gov'; tribune@nkctribune.com; Holly Myers; Allison Kimball (brooksideconsulting@gmail.com); tribune@nkctribune.com; J Markell; Mike Johnston; Holmstrom, Rick; Prilucik, Jacob (PrilucJ@wsdot.wa.gov)

Cc: Doc Hansen

Subject: Notice of Application: SP-14-00004 Boat Ramp

SP-14-00004 Boat Ramp Short Plat In County Network

SP-14-00004 Boat Ramp Short Plat Out of County Network

No SEPA Checklist was submitted with this application

Comment Period ends Monday, November 17, 2014.

Kittitas County has received the above referenced land use application. Agencies within the county network may review the application master file via the above link. Agencies outside of the county network may view the related documentation at the by following this link: <a href="http://www.co.kittitas.wa.us/cds/landuse.asp">http://www.co.kittitas.wa.us/cds/landuse.asp</a> and opening the designated file by application number or by opening the above link. Comments within the body of an email are encouraged, but may be submitted as attachments or via US Mail.

Kaycee K Hathaway Kittitas County Community Development Services/ Planner I Phone: (509) 962-7079

### Email: kaycee.hathaway@co.kittitas.wa.us

Notice: All email sent to this address will be received by the Kittitas County email system and may be subject to public disclosure under Chapter 42.56 RCW and to archiving and review.

From: Brenda Larsen

Sent: Friday, October 31, 2014 9:02 AM

**To:** Kaycee Hathaway

**Subject:** RE: Notice of Application: SP-14-00004 Boat Ramp

Attachments: Boat Ramp.doc

Here you go again! ©

*Brenda Larsen Fíre Marshal 509-962-7000* 

From: Kaycee Hathaway

**Sent:** Friday, October 31, 2014 9:00 AM

**To:** Brenda Larsen; 'Brent Renfrow (Brent.Renfrow@dfw.wa.gov)'; Candie M. Leader; Christina Wollman; 'Cindy Preston (cindy.preston@dnr.wa.gov)'; 'CROSEPACOORDINATOR@ECY.WA.GOV'; 'enviroreview@yakama.com'; Erin Moore; 'Gretchen.Kaehler@DAHP.wa.gov'; Holly Duncan; 'Jan Jorgenson (jorgenja@cwu.edu)'; 'Jessica Lally (jessica@yakama.com)'; 'jmarvin@yakama.com'; J Markell; 'Johnson Meninick (johnson@yakama.com)'; Julie Kjorsvik; Kim Dawson; 'linda.hazlett@dnr.wa.gov'; Lisa Iammarino; Lisa Lawrence; Mike Johnston; 'nelmsk@cwu.edu'; Patti Johnson; 'russell.mau@doh.wa.gov'; 'Teske, Mark S'; 'rivers@dnr.wa.gov'; Candi Blackford; 'Thalia Sachtleben (enviroreview@yakama.com)'; 'Brian.Sayrs@doh.wa.gov'; tribune@nkctribune.com; Holly Myers; Allison Kimball (brooksideconsulting@gmail.com); tribune@nkctribune.com; J Markell; Mike Johnston; Holmstrom, Rick; Prilucik, Jacob (PrilucJ@wsdot.wa.gov)

Cc: Doc Hansen

Subject: Notice of Application: SP-14-00004 Boat Ramp

SP-14-00004 Boat Ramp Short Plat In County Network

SP-14-00004 Boat Ramp Short Plat Out of County Network

No SEPA Checklist was submitted with this application

Comment Period ends Monday, November 17, 2014.

Kittitas County has received the above referenced land use application. Agencies within the county network may review the application master file via the above link. Agencies outside of the county network may view the related documentation at the by following this link: <a href="http://www.co.kittitas.wa.us/cds/landuse.asp">http://www.co.kittitas.wa.us/cds/landuse.asp</a> and opening the designated file by application number or by opening the above link. Comments within the body of an email are encouraged, but may be submitted as attachments or via US Mail.

Kaycee K Hathaway Kittitas County Community Development Services/ Planner I

Phone: (509) 962-7079

Email: kaycee.hathaway@co.kittitas.wa.us

Notice: All email sent to this address will be received by the Kittitas County email system and may be subject to public disclosure under Chapter 42.56 RCW and to archiving and review.

# REVENTOR OF THE MARSHAL

# KITTITAS COUNTY FIRE MARSHAL'S OFFICE

411 N. Ruby St., Suite 2, Ellensburg, WA 98926

Office (509) 962-7657 Fax (509) 962-7682

September 25, 2014

Kaycee Hathaway Community Development Services 411 N. Ruby Street, Suite 2 Ellensburg, WA 98926

Re: Boat Ramp (SP-14-00004)

Dear Ms. Hathaway:

After conducting a review of the above named project, I have the following comments:

- The driveway(s) for the new property must comply with Kittitas County Code, i.e. any driveway greater in length than 150' shall be no less than 16 feet in width.
- The addresses shall be posted at the front of the property and easily visible from the road to emergency responders.
- Any new structures or substantial development to existing structures will require a WUI permit.
- All future development must comply with the International Fire Code.

Any questions or concerns regarding fire service features may be directed to the Kittitas County Fire Marshal's Office at 509-962-7000.

Sincerely,

Brenda Larsen Fire Marshal



**Lynn Peterson**Secretary of Transportation

**South Central Region** 2809 Rudkin Road Union Gap, WA 98903-1648

(509) 577-1600 / FAX: (509) 577-1603 TTY: 1-800-833-6388 www.wsdot.wa.gov

November 17, 2014

Kittitas County Community Development Services 411 N. Ruby St., Suite 2 Ellensburg, WA 98926

Attention:

Kaycee K Hathaway, Staff Planner

Subject:

SP-14-00004 – Boat Ramp

I-90 MP 136.5 Left vicinity

We have reviewed the proposed project. The revised survey of the Boat Ramp Short Plat represents correctly WSDOT property adjacent to Lot 3. We have the following comments.

- The proposed project is adjacent to Interstate 90 (I-90). I-90 is a fully-controlled limited access facility with a posted speed limit of 70 miles per hour. No direct access to I-90 will be allowed.
- Stormwater and surface runoff generated by this project must be retained and treated on site, in accordance with regulating agencies' standards, and not allowed to flow onto WSDOT right-of-way.
- Any proposed lighting should be directed down towards the site and away from I-90.

Thank you for the opportunity to review and comment on this proposal. If you have any questions regarding our comments, please contact Rick Holmstrom at (509) 577-1633.

Sincerely.

Paul Gonseth, P.E. Planning Engineer

I mining Dispined

PG:

rh/mls

cc:

File #6, I-90

Bill Hicks, Real Estate Services

Terry Kukes, Area 1 Maintenance Superintendent

p:\planning\devrev\KittCo PW Boat Launch.docx